







### Mediterranean Water Knowledge Platform

#### Water information system, case of Lebanon

Presented by Ms. Mona FAKIH, Water Director – MEW, Lebanon

19-20 October 2017, Barcelona, Spain













#### Value of Water Information

#### For water policy planning and assessment

Knowledge of the resource, its status and evolution Aggregated indicators with socio-economic data

## Integrated water resources management and risk prevention with all stakeholders

Operational monitoring

## Essential for public information, awareness raising and participatory approaches

(local) status, simulation

Simultaneous combination of various levels of action: local, basin, regional, national, international, etc.

#### Water data in Lebanon

Meteorological, hydrological, and water data are collected by numerous agencies:

Meteorological data:

Civil aviation (available at a fee), LARI (free of charge)

Hydrological data:

LRA (namely surface water), and

Water data:

Water supply systems and water use (Water authorities/MEW)

Water quality data:

Limited to potable water, available through WE

Hydrological spatial data:

Collected through collaborative projects at MEW

Hydrological spatial data:

Collected through collaborative projects at MEW

## Data-related water challenges in Lebanon

#### Limited access to meteorological, hydrological, and water data:

- Not available in real time (e.g. LRA)
- Limited representativeness of the meteorological and hydrological network
- Requires MoU between different agencies
- Are available at cost (e.g. meteo data)

#### Fragmented cooperation between agencies collecting water data:

e.g. MEW, LARI, LRA,

#### Lack of data on:

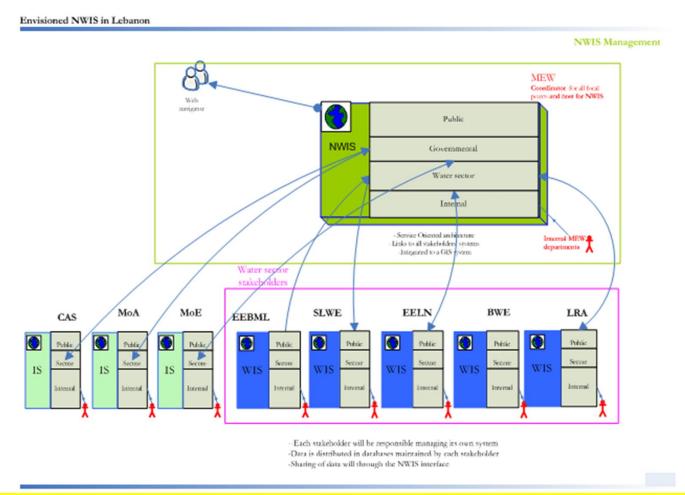
- Quantity and quality of surface and ground water resources (Lack of temporal series)
- Limited level of water quantity and quality monitoring networks

**IWRM Conceptual Framework (MEW Lebanon)** Legislative Framework Data Inventory (Assimilation) Laws, Policies, Hydrology, watershed physical and physiographic, climatic, Legislations, Regulations water use/demand, water quality, water systems, agriculture, land use/cover, socio-economic, etc **Feedback** Institutional **Acce**ptance Framework Endorsement Institutions, public Modeling / **Database** Analysis involvement, NGO's, **Analysis** (Spatial, GIS) (Spatial and etc (e.g. WEAP) temporal) Information Inquiries Communication Planning, Management, Lecision Making Planning: MEW, CDR, LRA, MOA, Stakeholders... Investment: (CDR, MEW, MOF...) **Operation:** (WE, LRA, Municipalities...)

### **Monitoring System**

(MEW, WE, LRA, MOE, MOA)

## Overview of NWIS and sub-systems overall architecture with the main stakeholders



 Feasibility study for National Information System is being carried by EMWIS, funded by FAO

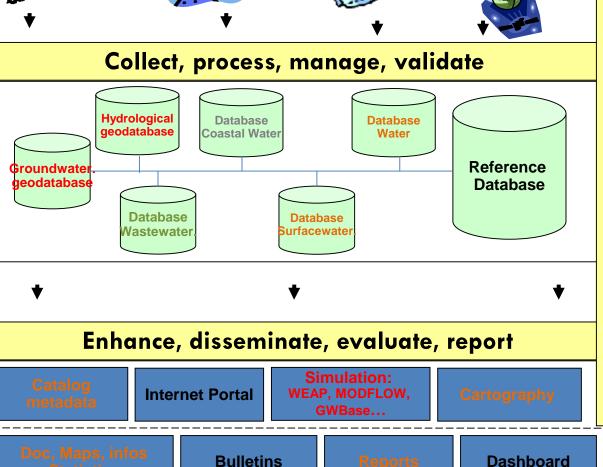
## **Information Components – MEW database**

- MEW
- MEW, Partially
- 3<sup>rd</sup> parties
  - Not available



Develop and implement an organization

Define the needs



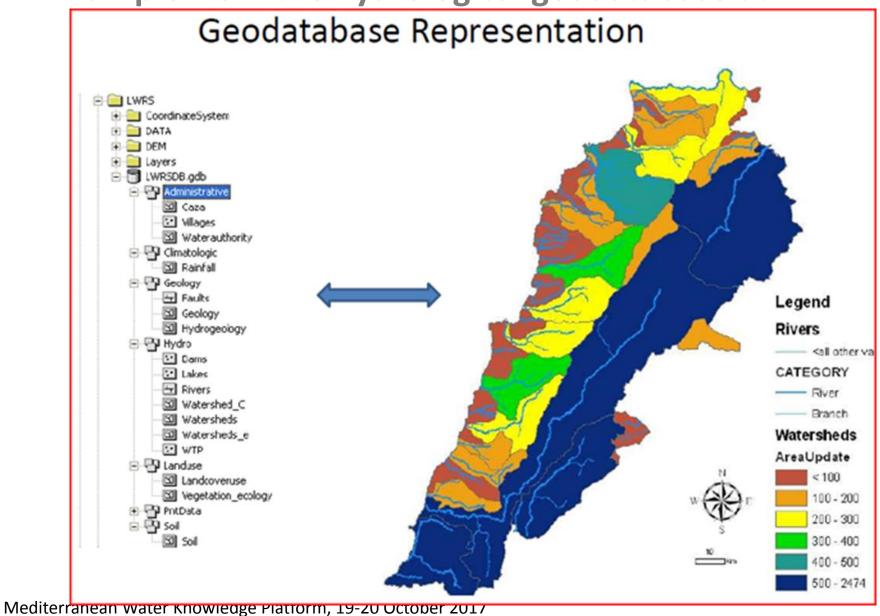
Application of the International Standards

CIFME - Liban

## Key water projects at MEW: Progress & achievements

- IWRM concepts: Creation of a framework for broad stakeholder participation
- Revision of water Legislation (2000) and its amendment (2001)
- National 10-year Strategy Plan for the Water Sector, updated in (2008)
- National Water Sector Strategy (NWSS) (approved March 2012)
- Water Code: cooperation programme between Lebanon and France. The
   Water Code has been submitted to the Council of Ministers for approval.
- Projet de Centre d'Information et de Formation aux Métiers de l'Eau
   C.I.F.M.E au Liban
  - This center has been labeled by UfM on 7th of April. Feasibility study has been recently implemented by OlEau and Funded by AfD".
  - NWIS framework was endorsed by the MEW as part of the Ded Sea declaration on the importance of national WIS.
  - Feasibility study for National Information system will be carried by EMWIS, funded by FAO – ongoing.
- SWIM H2020: "IWRM at the river basin scale, with a focus on capacity building and implementation aspects" – ongoing for the El Kelb Basin
- FAO's Water Accounting for Lebanon. Implementing the Agenda 2030 for water efficiency / productivity and water sustainability in NENA countries

## Example from the hydrological geodatabase at MEW



## **Example reference database**



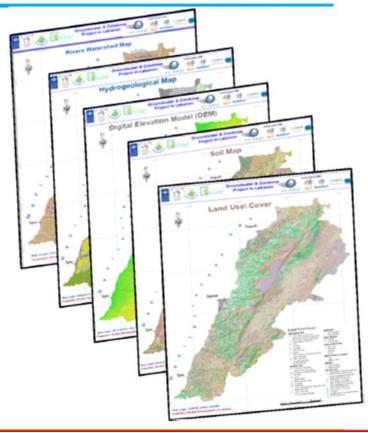
#### 1f. Groundwater Assessment and Database Project

26-11-2013





- Collection and assessment of data related to:
  - Meteorology
  - Hydrology
  - Hydrogeology
- A set of maps were generated at a scale 1/50,000 including:
  - Meteorology
  - Hydrology
  - Topography
  - Land use/cover
  - Soil
  - Geology
  - Hydrogeology
  - Snow



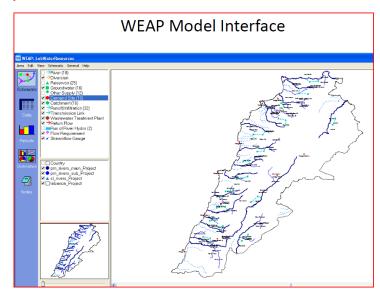
## **Example data: 3 Weather Stations on Orontes Basin**

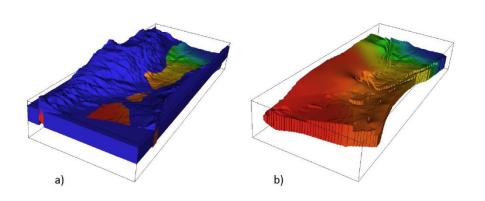


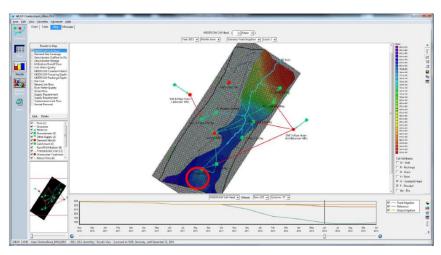


# Examples from water simulation models at MEW WEAP, MODFLOW, GWBase









### **MEW Vision**

For strengthening the National Policies and Strategies on Integrated Management of Water Resources

To improve knowledge of Resources, their uses and the status Governance and to Strengthen Administrative, Legal, Financial and Technical Capacity of the various organizations of the water sector.

In this context

MEW Initiated the creation of

Projet de Centre d'Information et de Formation aux Métiers de l'Eau C.I.F.M.E au Liban

## Projet de Centre d'Information et de Formation aux Métiers de l'Eau C.I.F.M.E au Liban

#### République Libanaise

MINISTERE DE L'ENERGIE ET DE L'EAU CIRECTION GENERALE DES RESSOURCES HYDRAULIQUES ET ELECTRIQUE VUE GENERALE DU PROJET -





## Achievements of MEW for the Center **Information Component:**

This center has been <u>labeled by UfM on 7th of April</u> by a unanimous decision of 43 Member Countries of the Union, under project of title: "Towards a Mediterranean Knowledge Platform on Water".

A preliminary study of a National Information system for Lebanon has been conducted by EMWIS, where Status report with proposed action plan was issued.

Budget: secured US\$ 2.7 from the MEW, and currently seeking support from international donors.









# Achievements of MEW for the Center Training Component:

Responding to the training needs of relevant staff members, both at management and governance level, and at technical level. of the Water Sector at all levels of responsibilities.

#### **Targets:**

Gouvernemental Institutions
Local Authorities
Private sector and Associations

Thematic coverage of all the water Professionals: management, operation and maintenance of drinking water, collection and treatment of sewage and irrigation.

Water awareness at all levels, level of farmers for best practices for preserving water resources



















### Mediterranean Water Knowledge Platform

www.semide.net/initiatives/MWKP

Mona FAKIH, Water Director

– MEW, Lebanon



With the support of the French Ministry for Environment, Foundation of Prince Albert 2 of Monaco, UfM Secretariat







#### Oral statements during the different roundtables

- o What would you expect as support from the Mediterranean Water knowledge Platform (i.e. international support)
- Looking at information on data standardization and expertise (including training) from other Mediterranean regions
- o What are the future development plans or operational activities for existing systems
- Finalizing the feasibility study for National Information system will be carried by EMWIS, funded by FAO.
- Implementing the NWIS under the umbrella of the CIFME center
- o What are the budget required for these future developments or running costs
- Will be estimated based on the feasibility study for National Information system will be carried by EMWIS, funded by FAO.
- o What are the main challenges
- Availability of real-time meteorological and hydrological data from national agencies.
- Completing the representativeness of observation network.
- Implementing groundwater and water quality monitoring network.